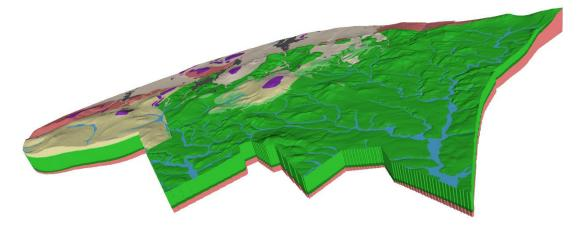


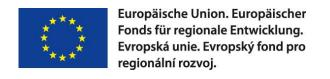


#### Content – Conceptual and Hydraulic model of Lückendorf-Oybin site: Methodology, results so far, expected outputs

- Methodology
  - Overview
  - Modelling structure
  - Groundwater flow modelling
- Conceptual model
- Boundary conditions
- Hydraulic model
- Results
- Expected outputs

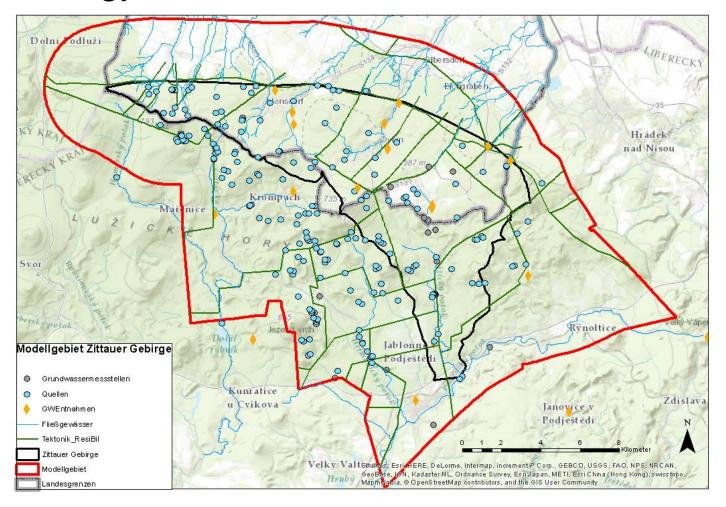


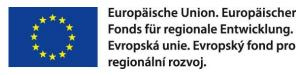
FIS Hydrogeologie, LfULG





#### Methodology - Overview





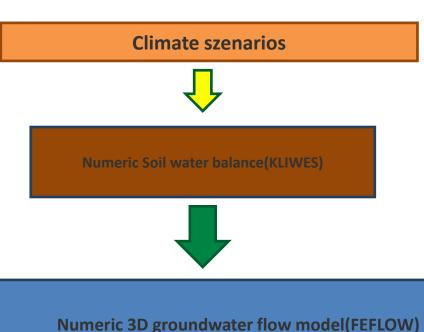


#### Methodology - Modelling structure

Meteorologic data of different szenarios

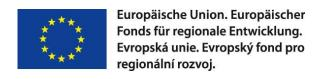
**Calculated groundwater recharge** 

Useage specific, cimate orieantated groundwater levels





**Geologic 3D structural model** 

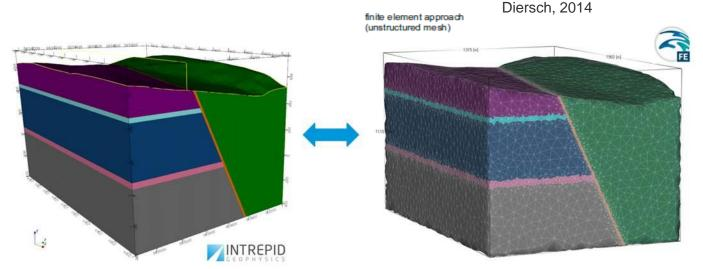




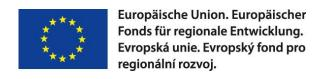
## Methodology – groundwater flow modelling

- Numeric Flow Modelling with FEFLOW
- Inclined Lusatian Overtrust
- Unstructured mesh





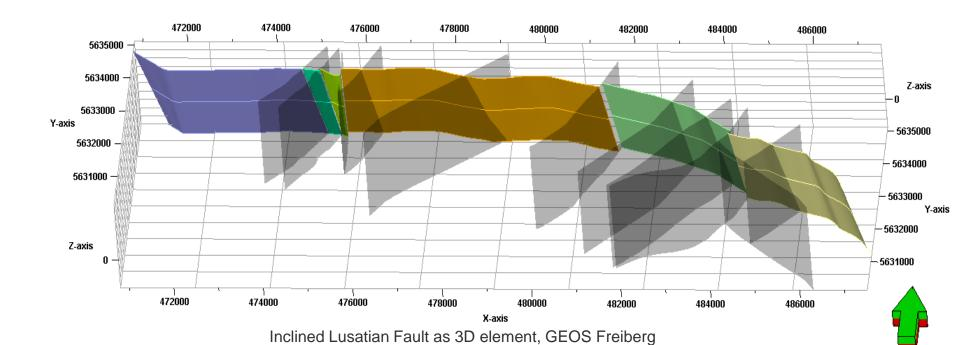
**DHI WASY** 

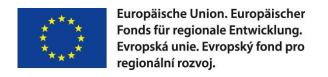




- Lusatian Overtrust: North and north east boundary
  - Seperated segments by crossing faults
- Blocked and offset

- Slope of basement inclined to the south
- I Some tertiary dykes

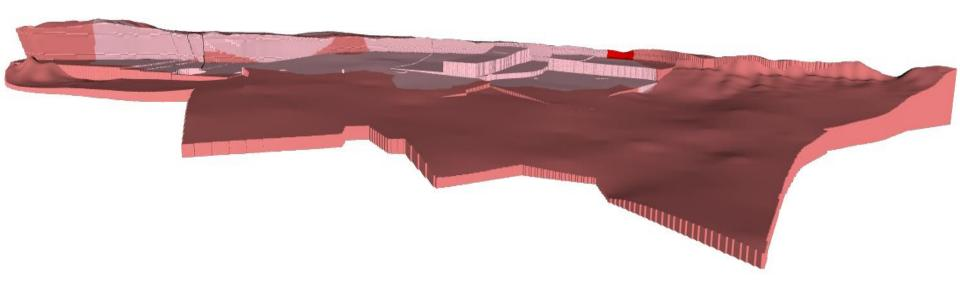







- Lusatian Overtrust: North and north east boundary
  - Seperated segments by crossing faults
- Blocked and offset

- Slope of basement inclined to the south
- I Some tertiary dykes



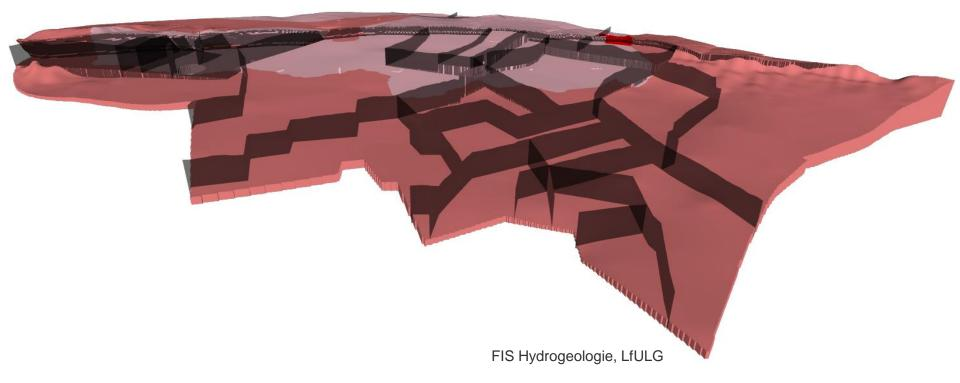
FIS Hydrogeologie, LfULG

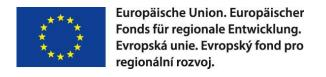




- Lusatian Overtrust: North and north east boundary
  - Seperated segments by crossing faults
- Blocked and offset

- Slope of basement inclined to the south
- I Some tertiary dykes

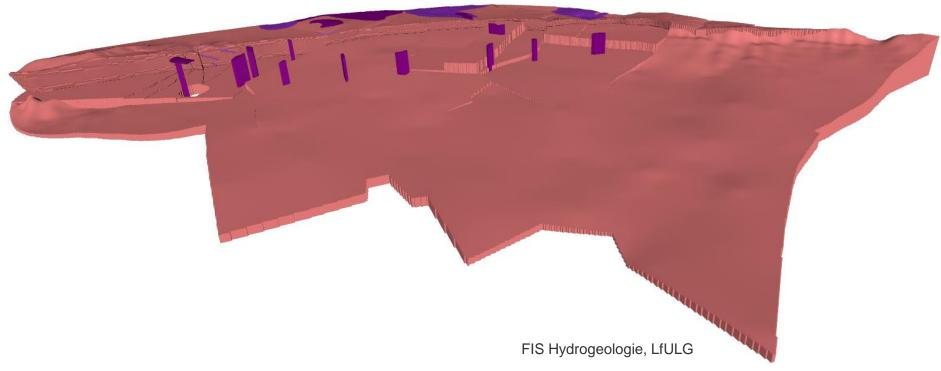







- Lusatian Overtrust: North and north east boundary
  - Seperated segments by crossing faults
- Blocked and offset

- Slope of basement inclined to the south
- I Some tertiary dykes





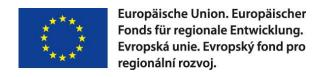


#### Conceptional model – Oberhässlich Fm.

- Coarse grained sandstone sediments
  - Aquifer is blocked and offset
  - Slope inclined to the south

- Boundary: Lusatian Trust (LT)
- South east groundwater recharge region



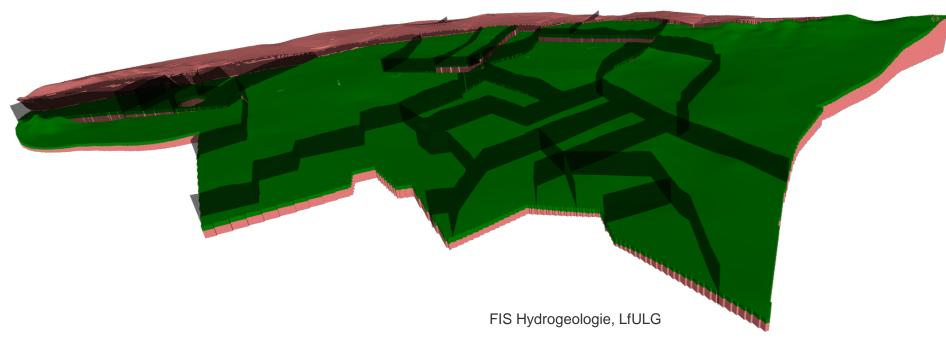





### Conceptional model – Oberhässlich Fm.

- Coarse grained sandstone sediments
  - Aquifer is blocked and offset
  - Slope inclined to the south

- Boundary: Lusatian Trust (LT)
- South east groundwater recharge region

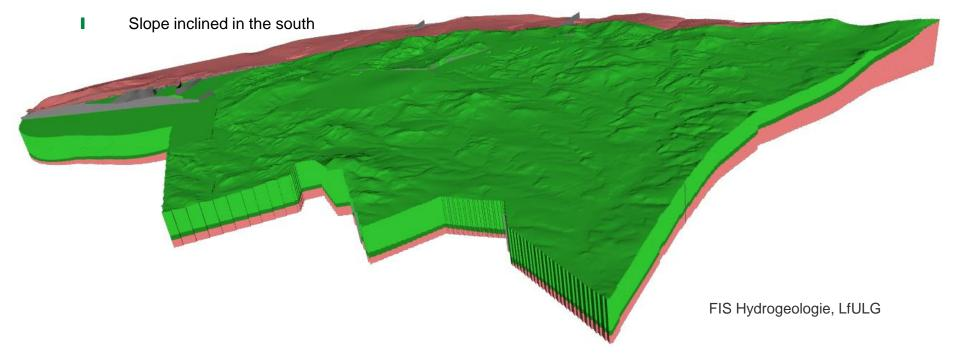


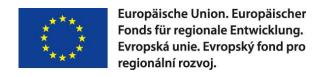




#### Conceptional model – Dölzschen Fm. + Oybin Fm.

- I Fine grained limestones acting as a aquitard
- Coarse grained sandstones with conglomerate enclosures
  - Blocked with offset

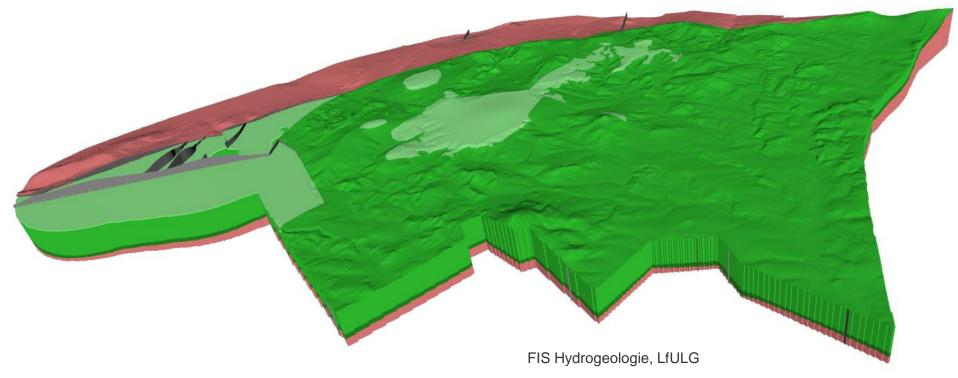


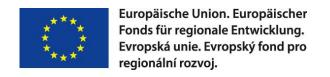




## Conceptional model – Lückendorf Fm.

- Fine grained groundwater aquitard
  - Partly distributed in the area

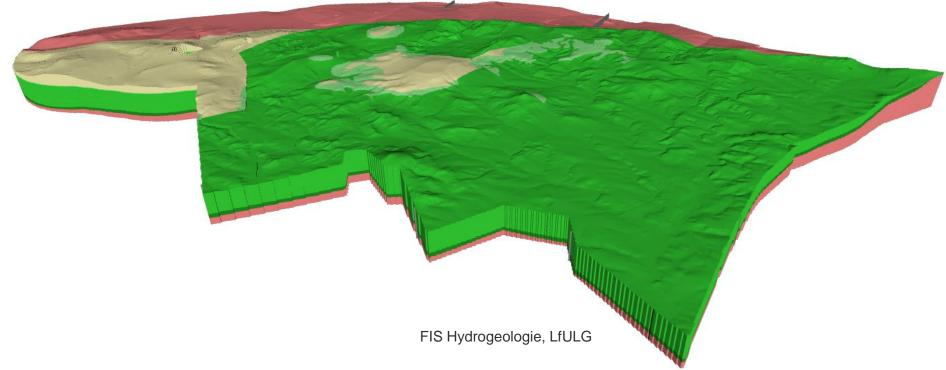


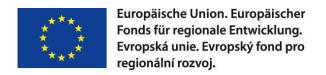




## Conceptional model – Waltersdorf Fm.

- Fine till middle grained sandstones which alternate
- Partly drisributed in the hole area







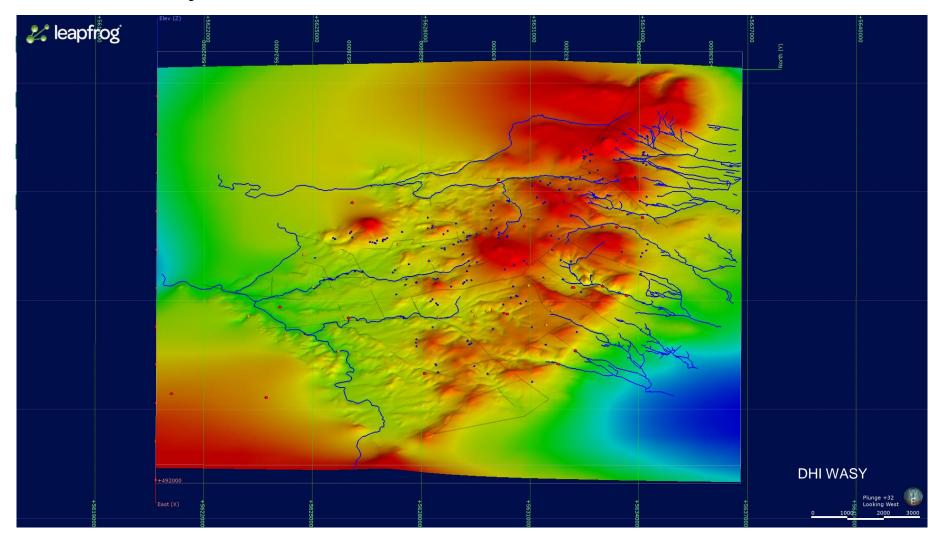
## Boundary conditions - Rivers


- Rivers in Saxony and east Czech Rep. Contribute to Neiße river
- Czech rivers in the South contribute to Elbe river
- Due to high infiltation there is less runoff
- No gauging station





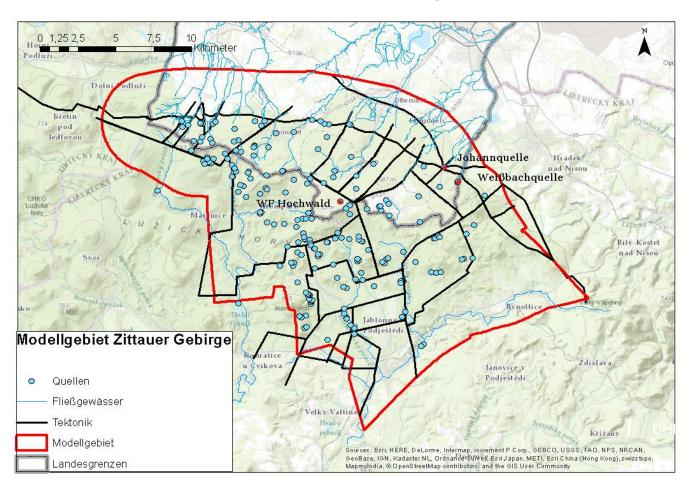
# Boundary conditions - Rivers

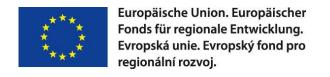






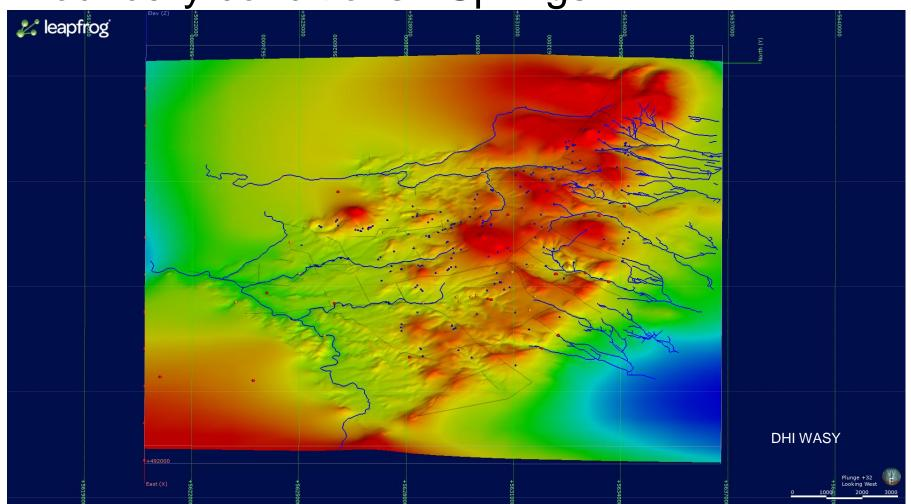
## Boundary conditions - Springs








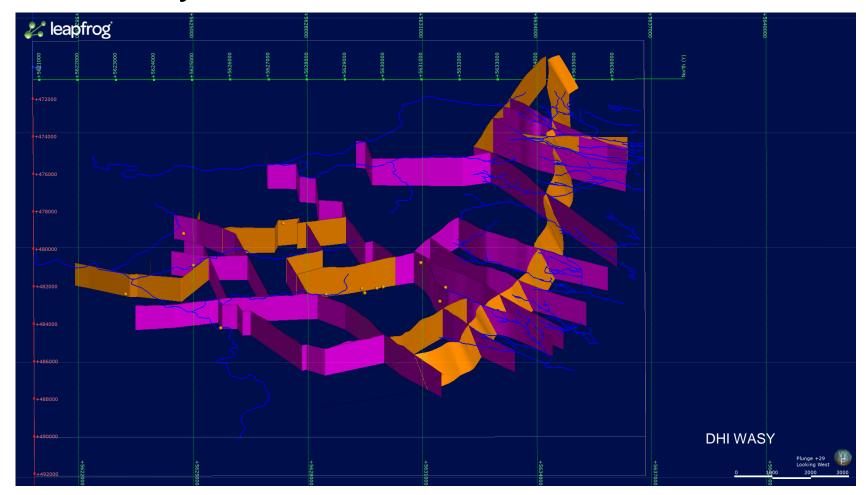
Boundary conditions - Springs

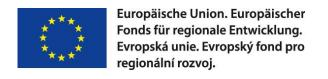






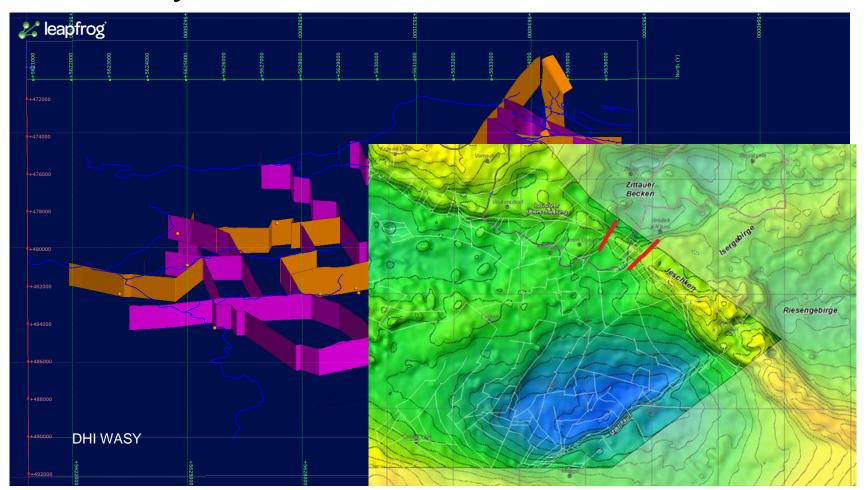
## Boundary conditions - Faults








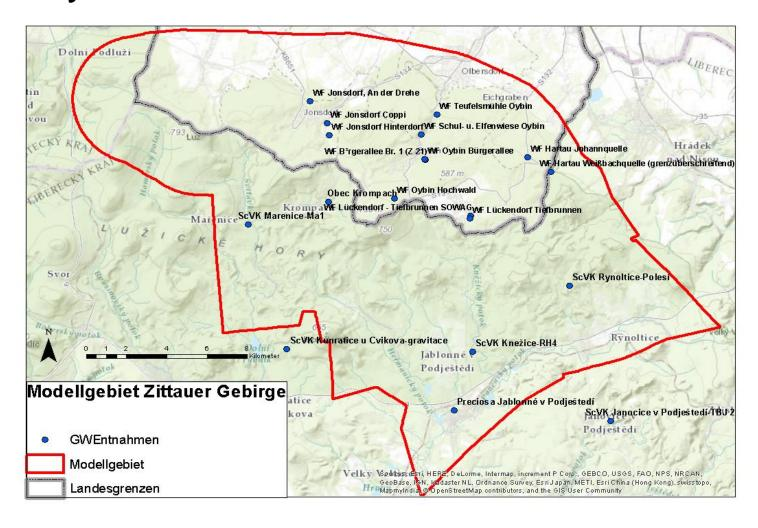
# Boundary conditions - Faults








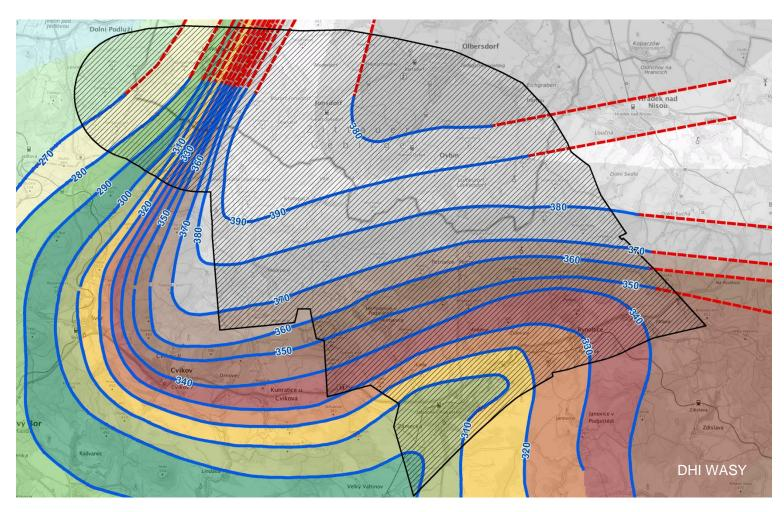
### Boundary conditions - Abstraction

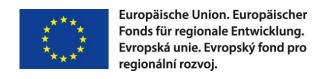






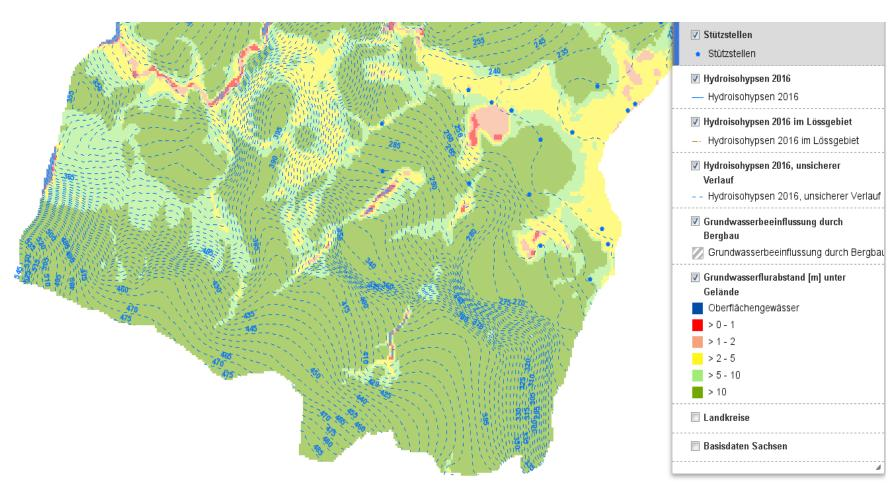
#### Hydraulic model

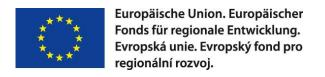






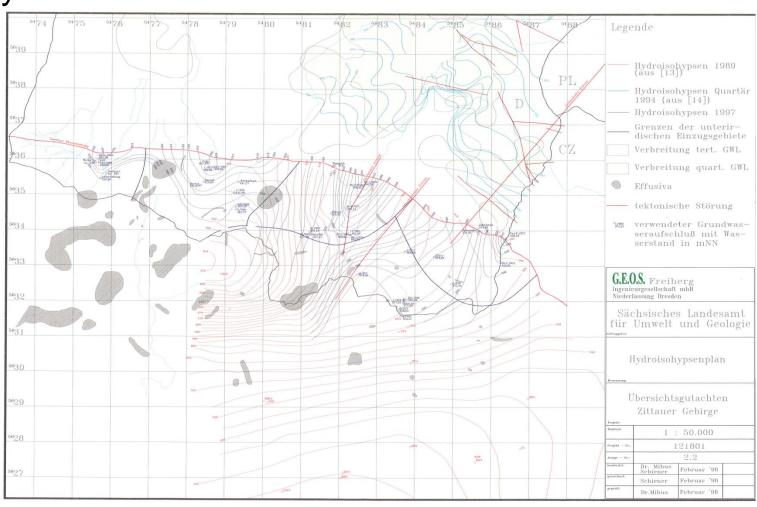
#### Hydraulic model







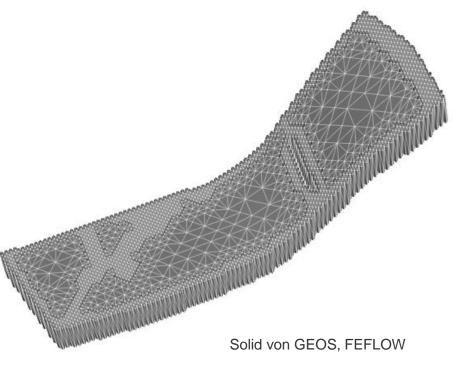
#### Hydraulic model

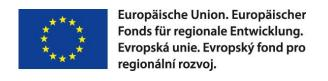




#### Results

- Import HyK50 solides in FEFLOW
  - Problem: 25 m discretisation of HyK50
  - too many nodes for implementation
  - Thinning of the discretisation in hydrogeological less importent regions
- Remeshing in FEFLOW
  - Problem: Self intersection





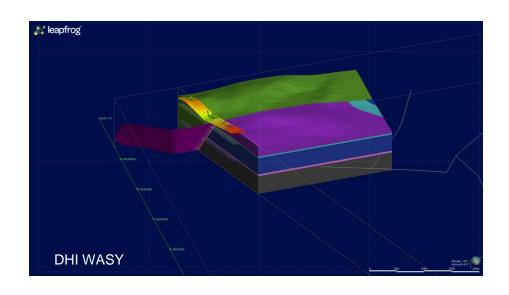


#### Expected output / problems

- Output
  - Usage specific, cimate orieantated groundwater levels
  - I Groundwater mass balance in regard to climate and water abstraction

#### Problems

- Highly complex model
- Anisotropy
- Hydraulic Properties of the faults
- Few monitoring wells







#### Thank you for your attantion!

